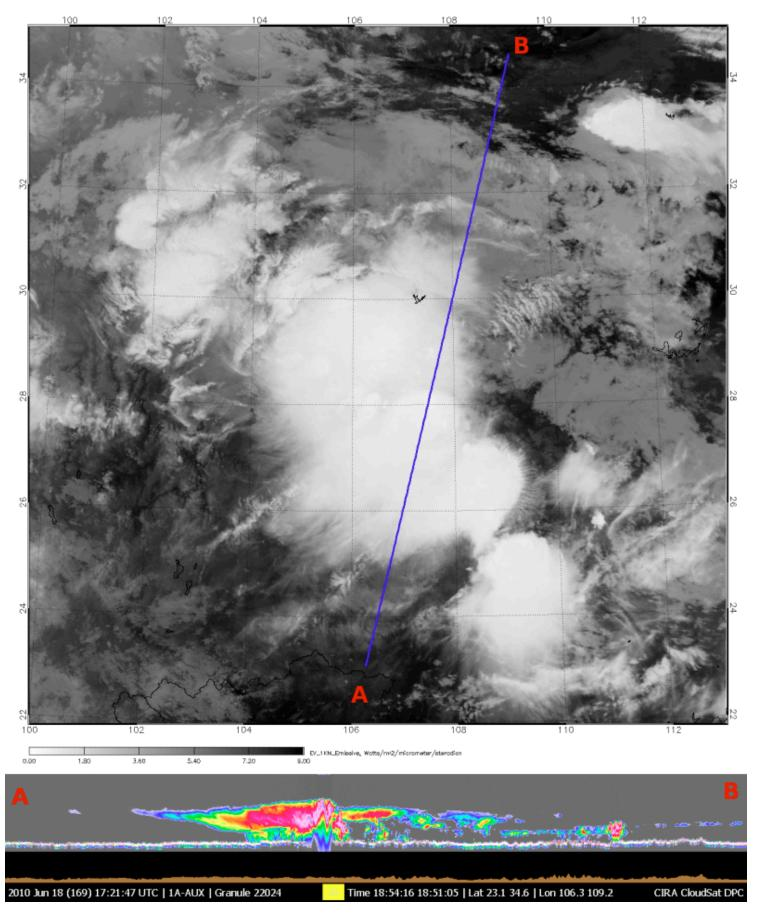
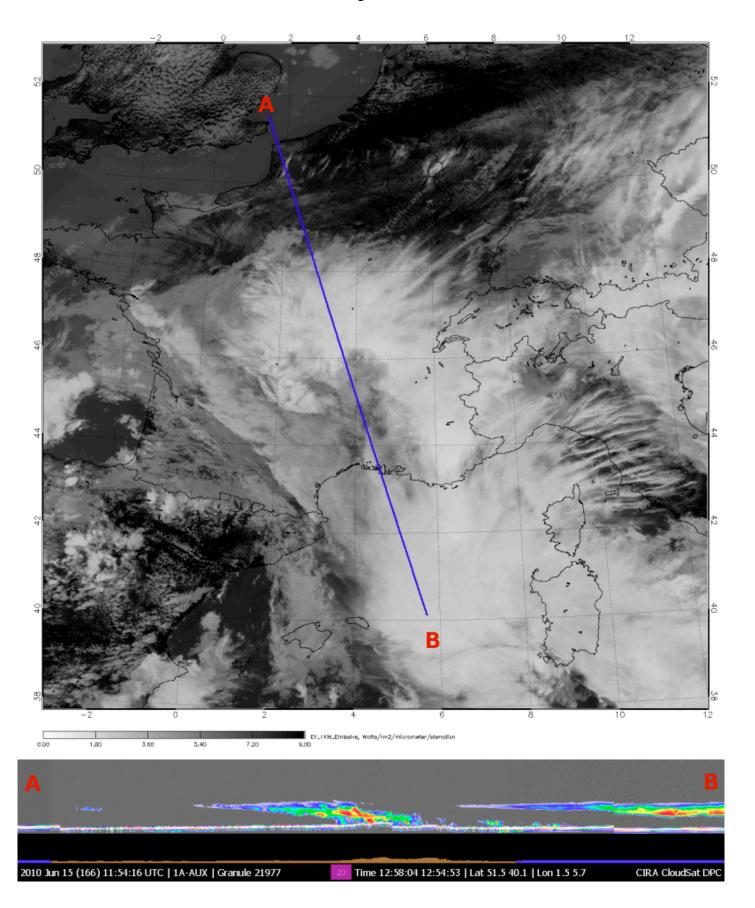
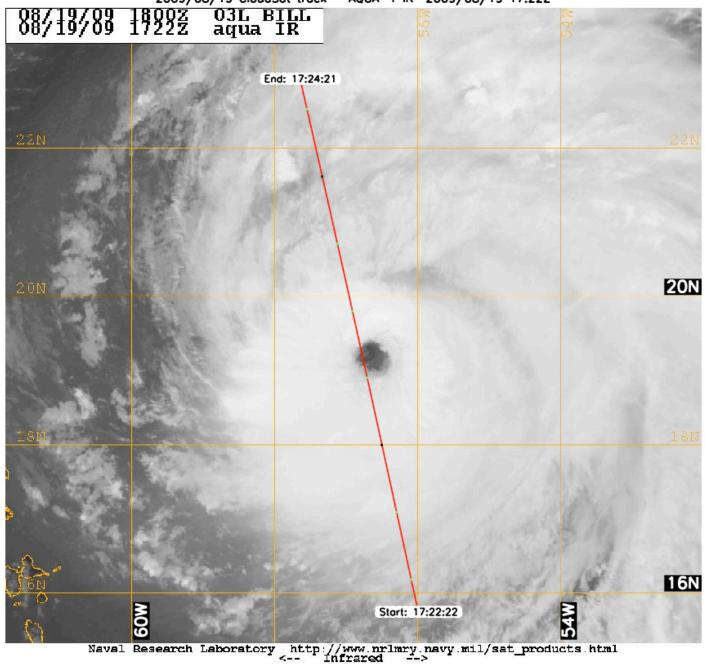
Flooding in China

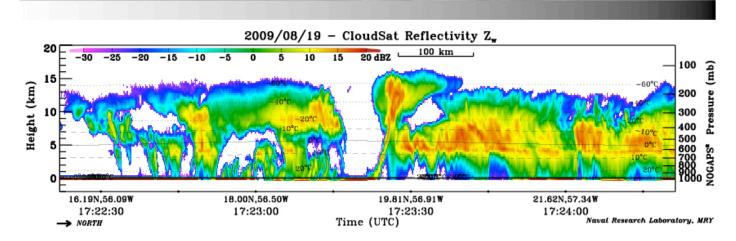


Flooding in France



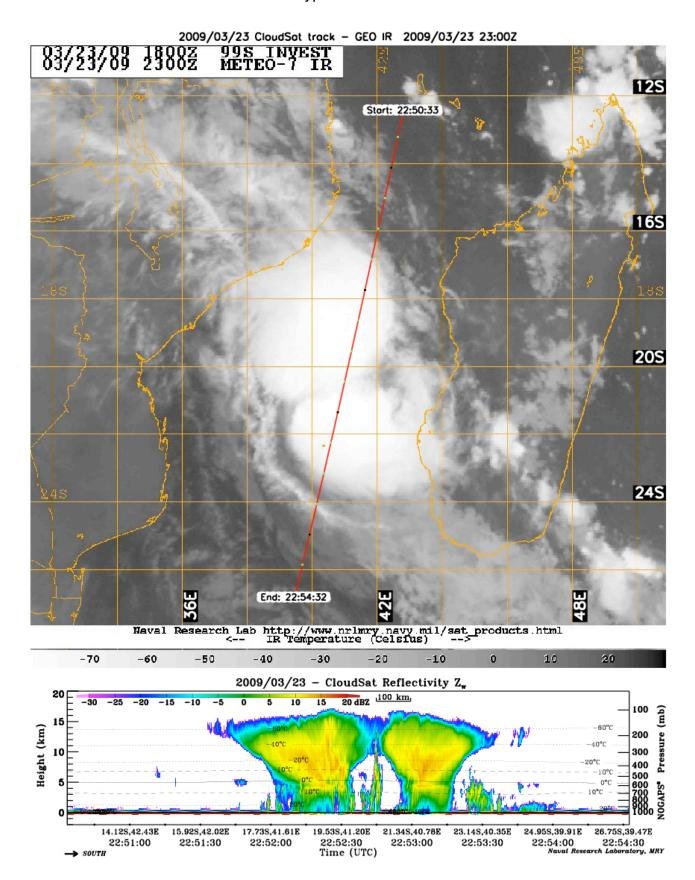
2009/08/19 CloudSat track - AQUA-1 IR 2009/08/19 17:22Z

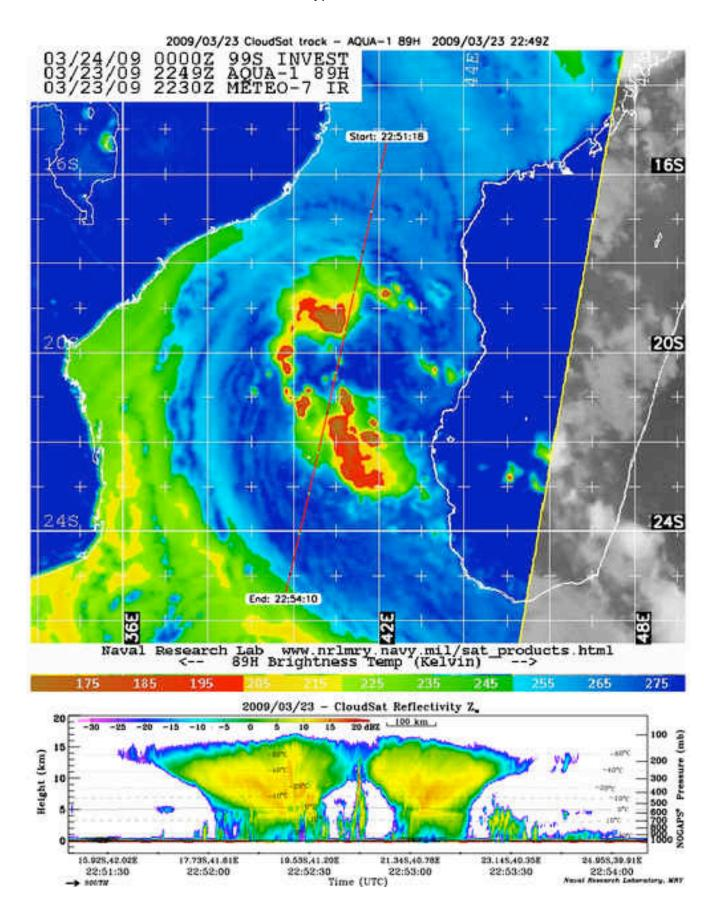


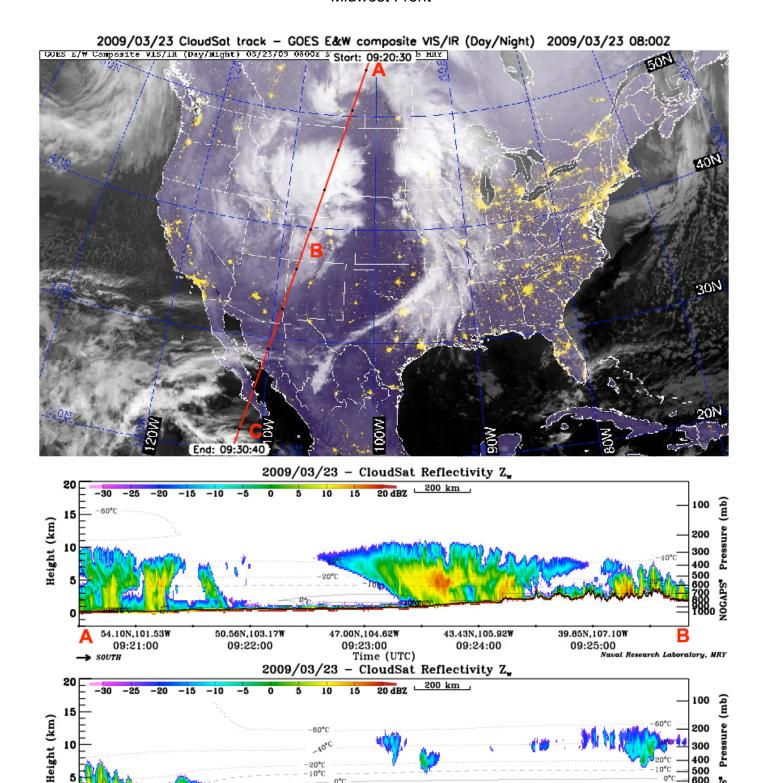


Hurricane Bill

Typhoon Izilda I







-20°C

29.06N,110.16W

09:28:00 Time (UTC)

25.45N,111.07W

09:29:00

32.66N,109.21W

09:27:00

36.26N,108.19W

09:26:00


SOUTH

300 400

-10°C

09:30:00
Naval Research Laboratory, MRY

21.83N,111.95W



-20°C

29.06N,110.16W

09:28:00 Time (UTC)

25.45N,111.07W

09:29:00

32.66N,109.21W

09:27:00

36.26N,108.19W

09:26:00

SOUTH

300 400

-10°C

09:30:00
Naval Research Laboratory, MRY

21.83N,111.95W

June 3, 2009

